





# Architecture

- Review of approach to Phase 1 & 2
- Phase 1 updates
- Phase 3 : Bridge District 'on the boards'
- Design guidelines

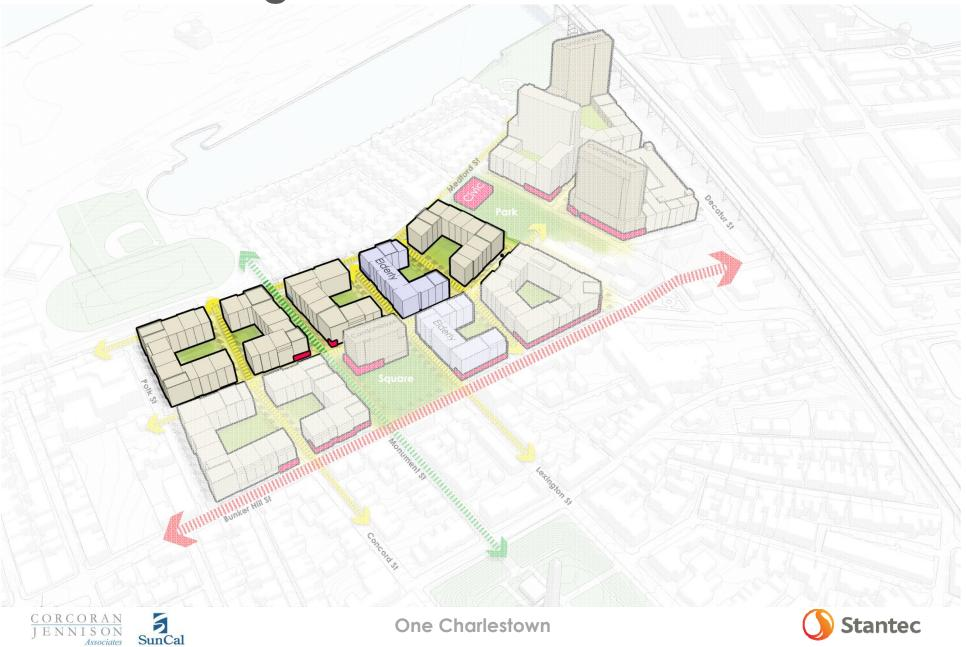




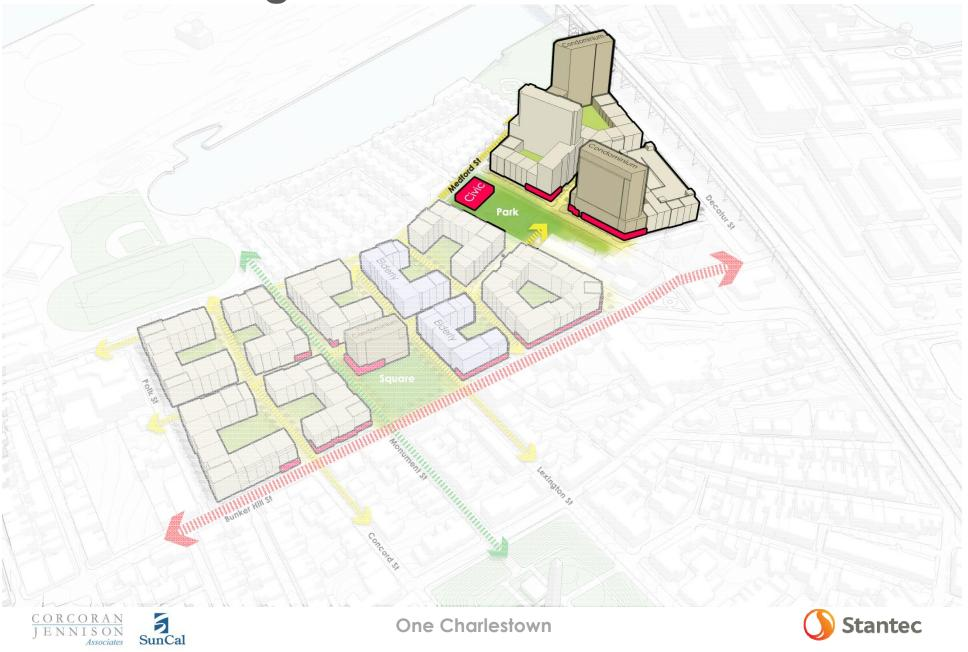
### **PNF Massing : Phase 1**



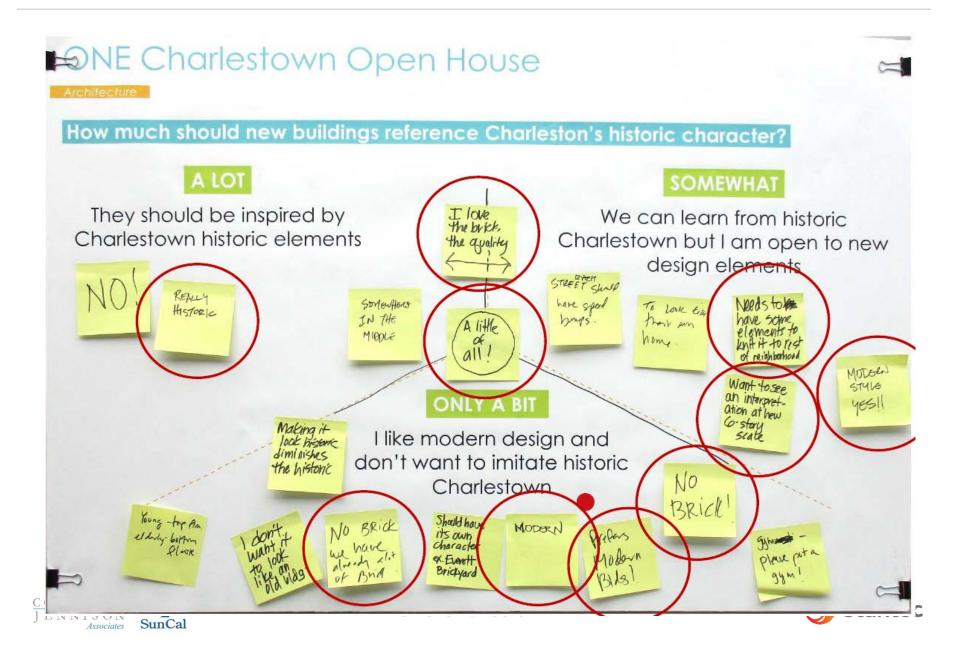
### PNF Massing : Phase 2



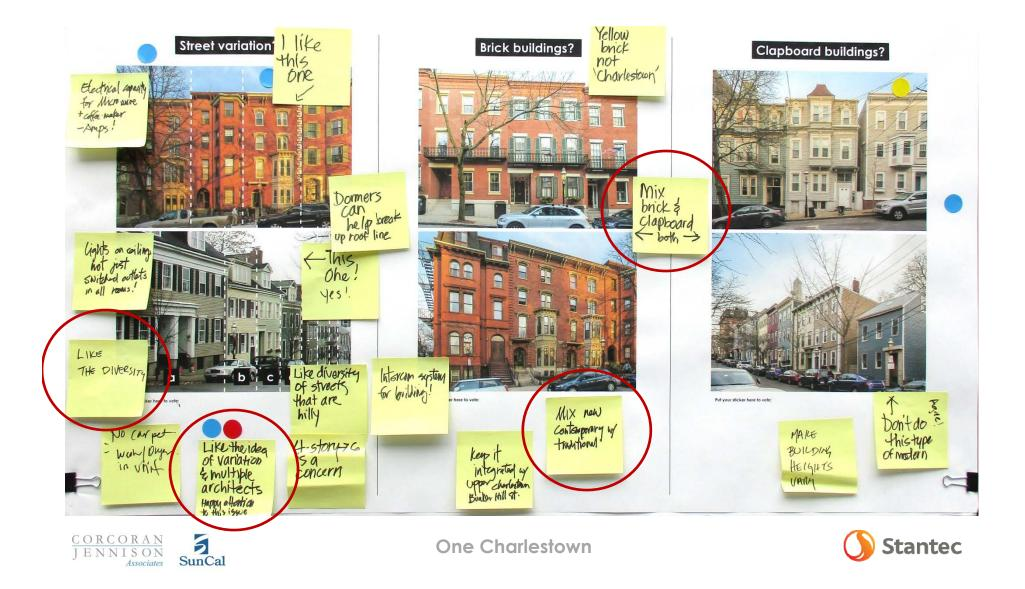
### **PNF Massing : Phase 3**



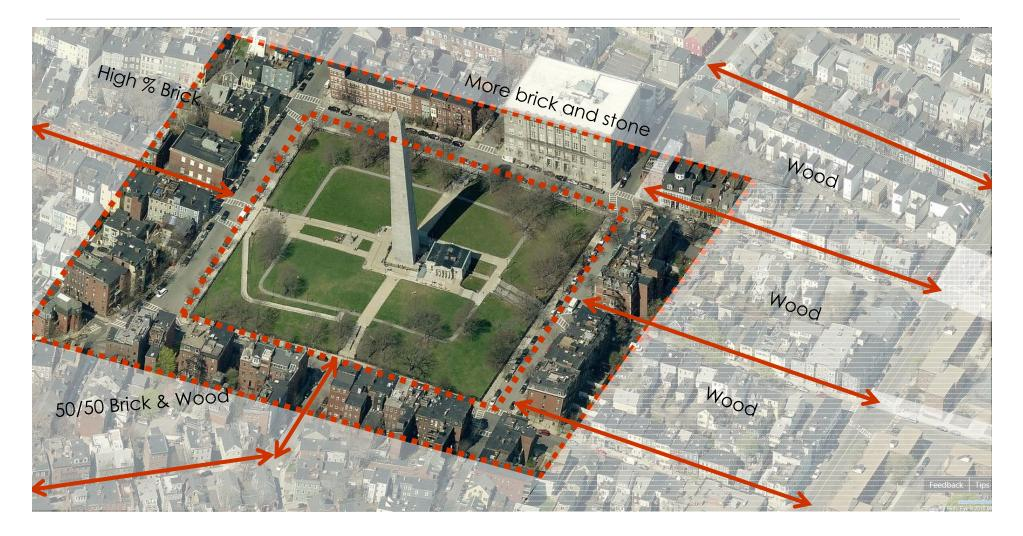
### **Community Open House**



### **Community Open House**



#### **Observation 1 : Formality & Materials**







#### Master Plan Diagram



#### Reddish blocks = more masonry; light blocks = more siding



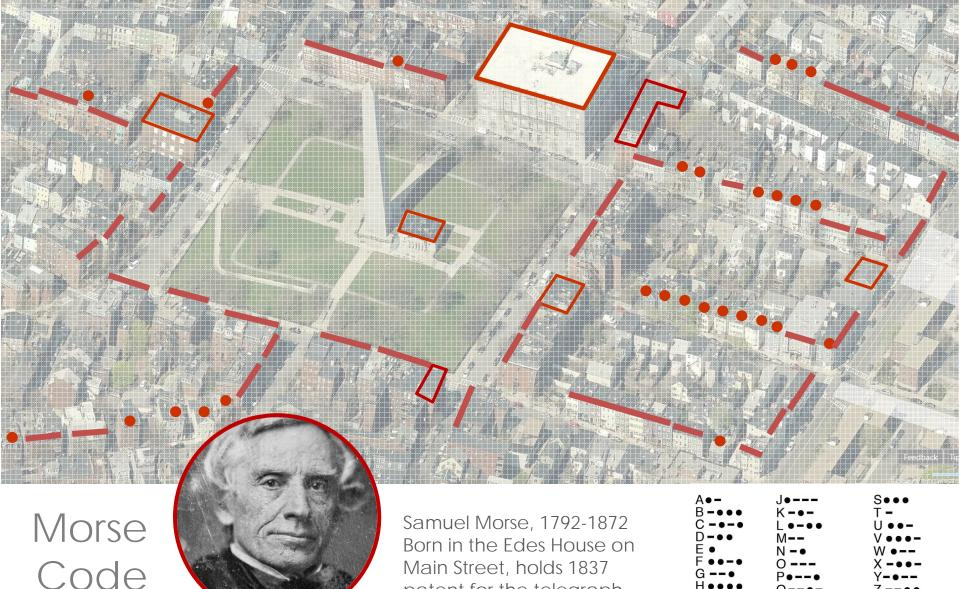


#### **Observation 2: Massing & Facades**

CORCORAN JENNISON

Associates

SunCal



patent for the telegraph One Charlestown

#### 5 Firms Collaborate on Phase I



Heard from several Charlestown residents at the Community Open House



### Kit of parts







### Example of 'Morse Code' Façade Approach



Phase 1 elevation along Bunker Hill Street (example)

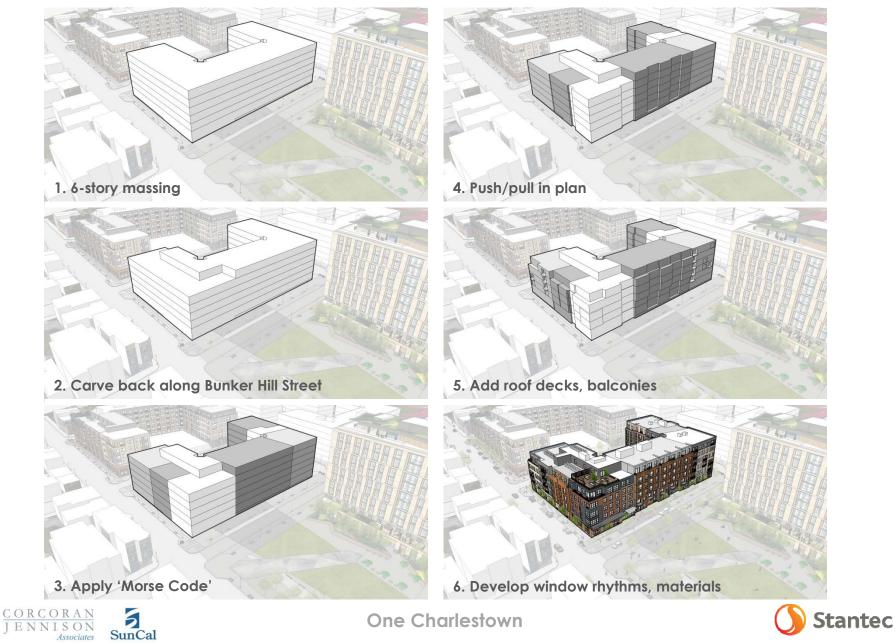


Charlestown historic photographs for reference

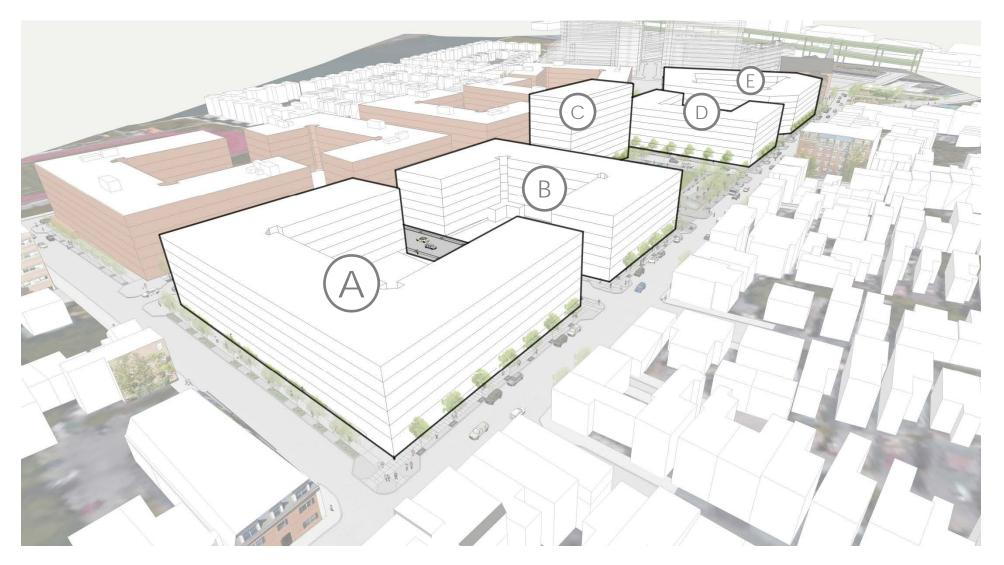




### **Design Strategy : 1 block**



### Design Strategy : Phase 1 blocks







### Design Strategy : Phase 1 blocks







### Design Strategy : Phase 1 blocks







## Phase 1 Updates Block D @ Bunker Hill Street







## Phase 1 Updates Block D @ Bunker Hill Street







## Phase 1 Updates Block D @ Bunker Hill Street







Block C @ New Park







Block C @ New Park







 $Block \ C \ @ \ Center \ Street}$ 







 $Block \ C \ @ \ Center \ Street}$ 







### Block E @ Bunker Hill Street







### Block E @ Center Street







### Original BIOCK E Plans







### Original Block E @ Bunker Hill Street







### Original Block E @ Tufts Street





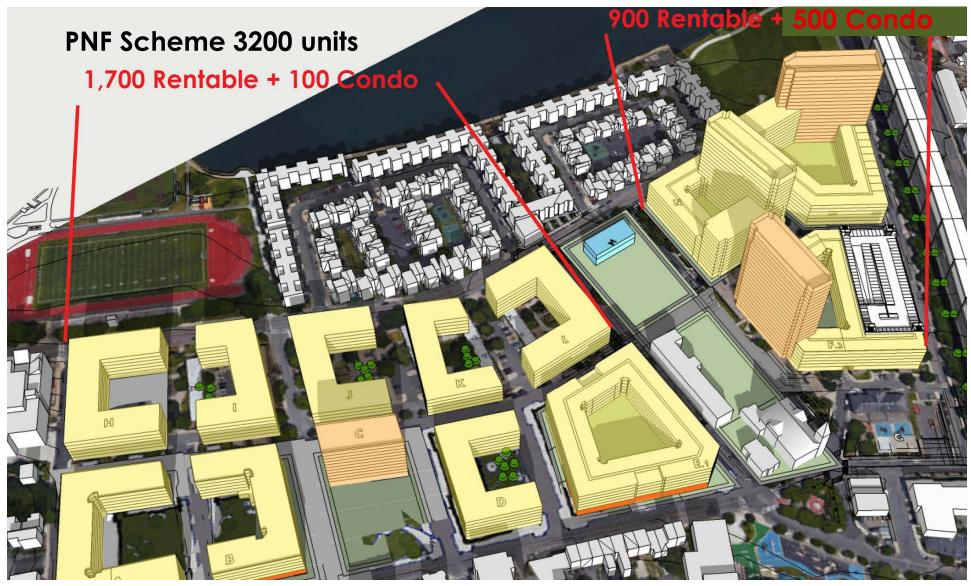


# Architecture

- Review of approach to Phase 1 & 2
- Phase 1 updates
- Phase 3 : Bridge District 'on the boards'
- Design guidelines







• Too tall, too dense, blocks Monument views from Tobin





### Goals of Redesign effort


- Reduce # of towers
- Get tower off of Medford St.
- Break down block sizes
- Improve pedestrian realm
- Maximize views







#### View study – perp. to Center Street



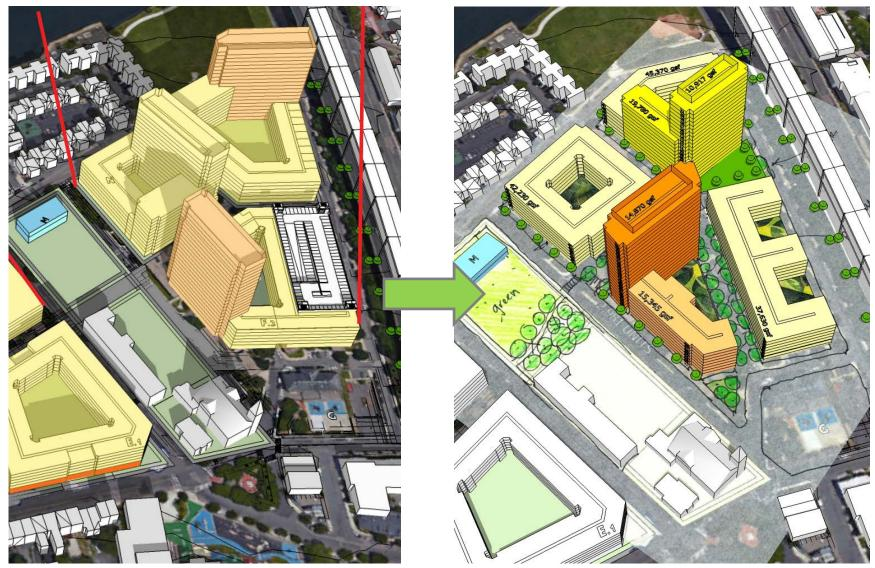
#### View study – perp. to Tobin



#### View study – parallel to Center St.



#### **Bridge District Option**







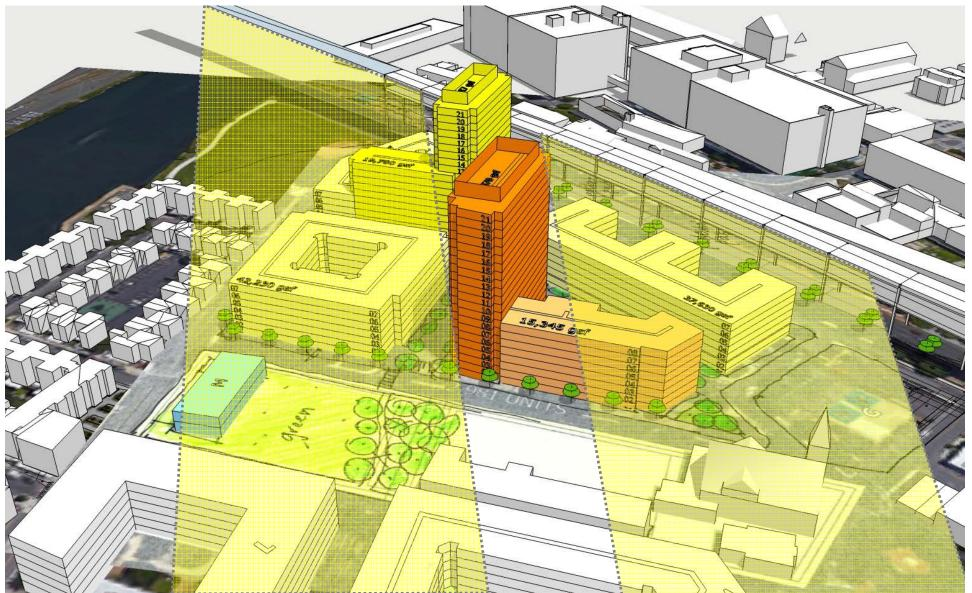
#### Bridge District Option : Plan







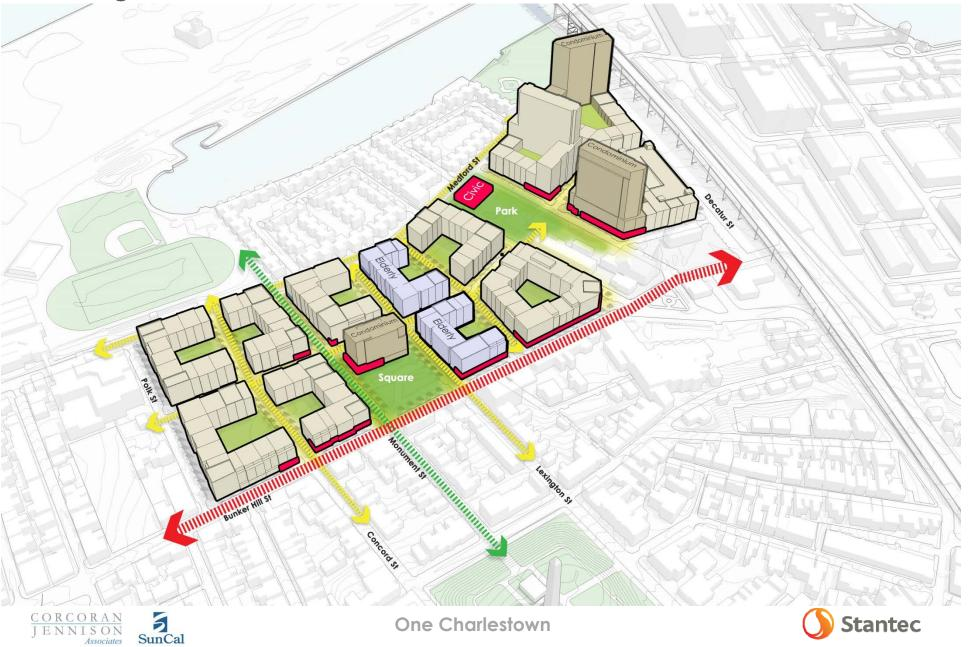
#### Views toward the Monument







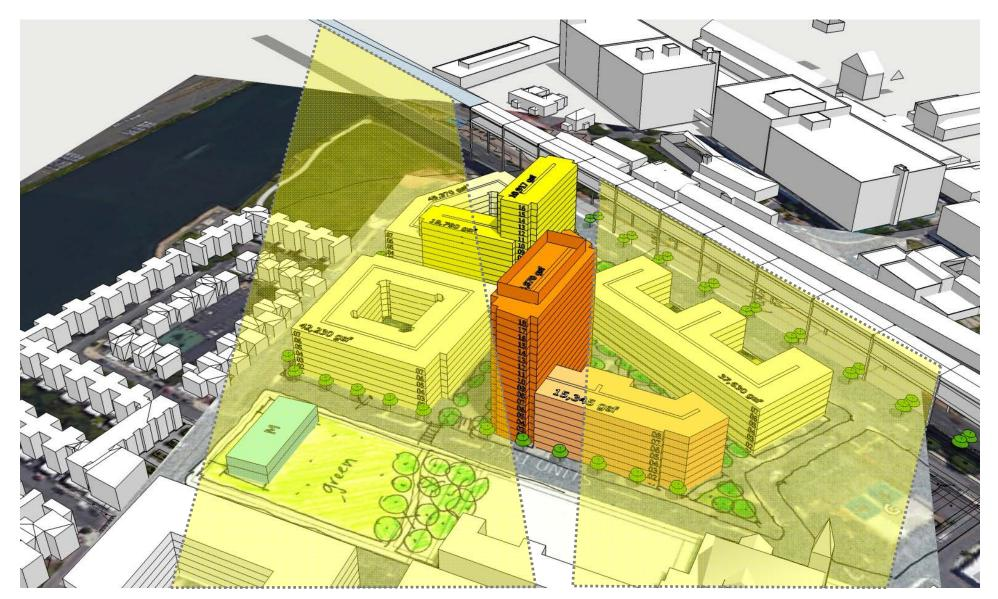
#### **Design Guidelines**







#### Views toward the Monument







#### View from New Town & playing fields

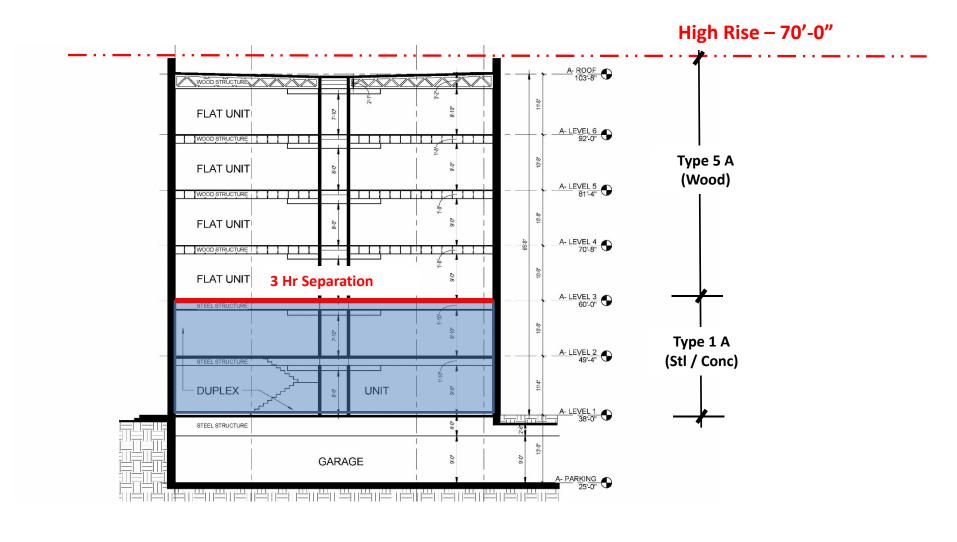






### Construction Type Diagram – 4 over 2

Mixed Income Rental



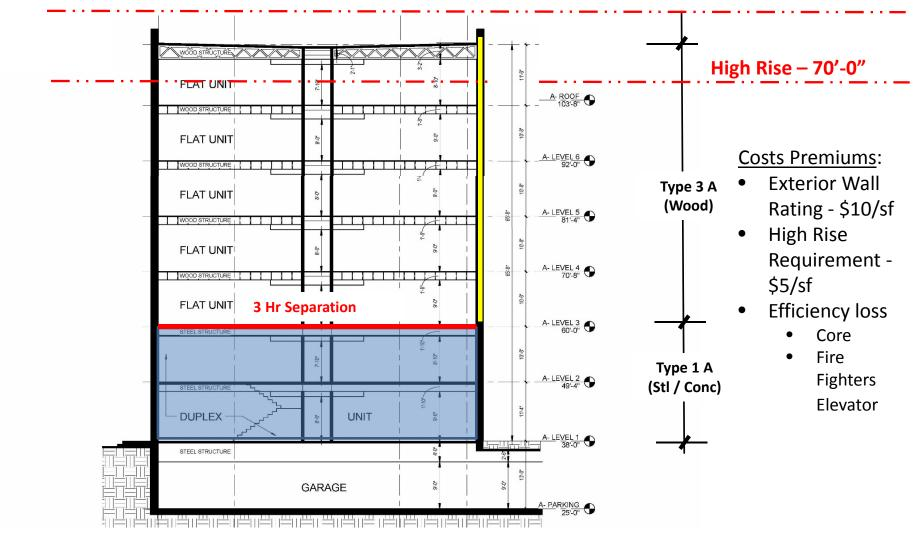




#### Construction Type Diagram – 5 over 2

Mixed Income Rental

Max Allowable – 85'-0"



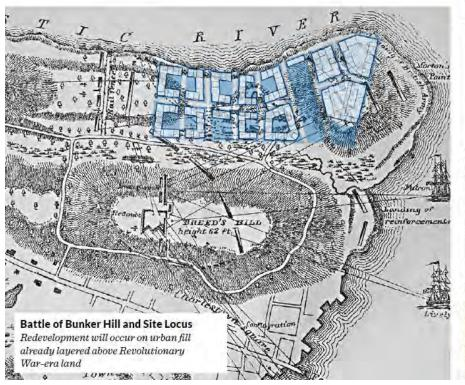




### Preservation Group/NPS What is the Story

#### Tell Charlestown's story

Layer the site's rich history into landscape architecture and cultural programming.
















### History/ Public Art How is the story told



### Open Space

DM







Streets

DM







Sidewalk Types

### Create a safe, walkable, inviting neighborhood

Activate sidewalks, prioritize pedestrians, and foster social interaction among diverse residents and neighbors.







100	Sidewalk Width	Primary Building Façade Type	Sidewalk Zones			
Sidewalk Typology Names			Green & Furnishings Zone	Pedestrian Zone	Frontage Zone	Street Names
S-CTR	18'	Porches	4'	5'	9'	Center Street
S-NOSO	17'	Varies	5'	5'	7'	N/S Streets: Polk, Lexington, Tufts, Corey, T Street, Decatur
S-MONU	17'/19'	Stoops	5'	5'	7' E, 9' W	Monument Street
S-COURT	9'	Courtyards	4'	5'	0'	Streets adjacent to courtards: Concord, TBD Street
S-BH	12'	Retail	4'	8'	0'	Bunker Hill Street
S-MED	15'	Varies	8'	7'	0'	Medford Street



### Sidewalk Types

S-CTR sidewalks are 18'-0" wide and occur on the east-west spine of Center Street. Due to the significant number of combined stoops, the Frontage Zone width is maximized to allow for ample combined stoop depth and access. Therefore, the Green/Furnishings Zone will provide shade and amenities and the typical Pedestrian Zone width is maintained.

	S-CTR Sidewalk Zone Goals	-
Green/Furnishings Zone	Pedestrian Zone	Frontage Zone
4'-0"	5'-0"	9'-0"





Street Tree - Honey Locust



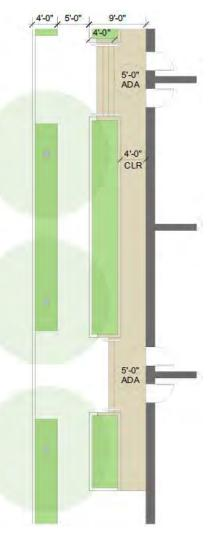
Steel Planter Curb











### Sidewalk Types

S-NOSO sidewalks are 17'-0" wide and occur along streets that run north-south with ground floor uses that vary by block. S-SONO sidewalks have generous Green/Furnishings Zones and a typical 5'-0" Pedestrian Zone, while the generous Frontage Zone accommodates depth of stooped entries. Adjacent parks and courtyards may encroach on the Frontage Zone where they occur.

S-NOSO Sidewalk Zone Goals							
Green/Furnishings Zone	Pedestrian Zone	Frontage Zone					
5'-0"	5'-0"	7'-0"					







Group Stoops

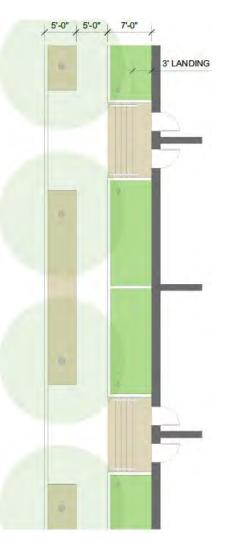


Fence, Curb, and Edge Details













### Sidewalk Types

VARIES

5'-0'

S-MONU sidewalks on Monument Street will have a differentiated character to set off this important link south to the Bunker Hill Monument. Widths are 17'-0" on the east and 19'-0" on the west side of Monument Street. The Green/Furnishings Zone is generous to accommodate special elements; the typical Pedestrian Zone width is maintained; and the Frontage Zone is generous to accommodate stoop entries.

S-MONU Sidewalk Zone Goals					
Green/Furnishings Zone	Pedestrian Zone	Frontage Zone			
5'-0"	5'-0"	7'-0" (east side) and 9'-0" (west side)			





Tucked In Seating



Elevated Paving at Tree Pit



**Paving Detail** 



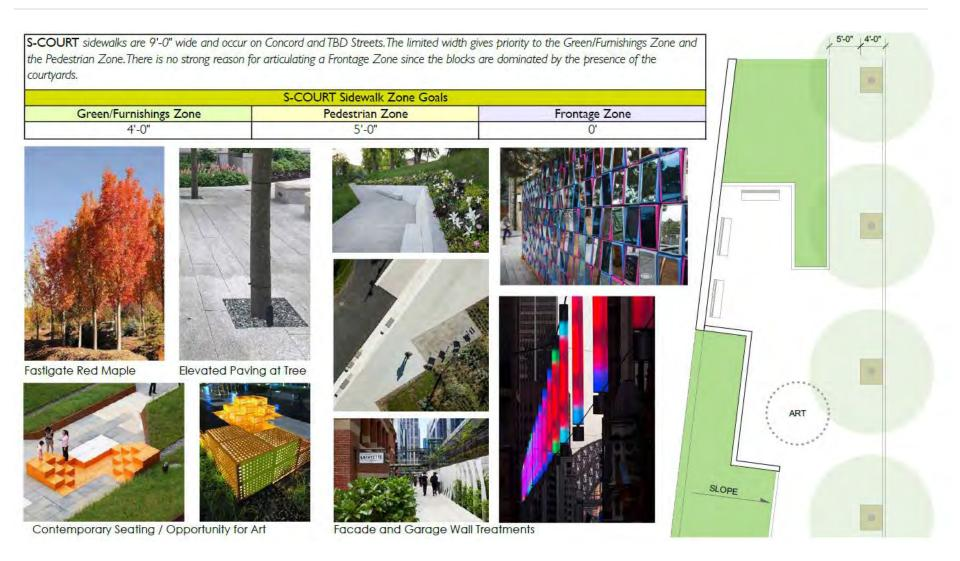
Contemporary Material at Frontage Zone







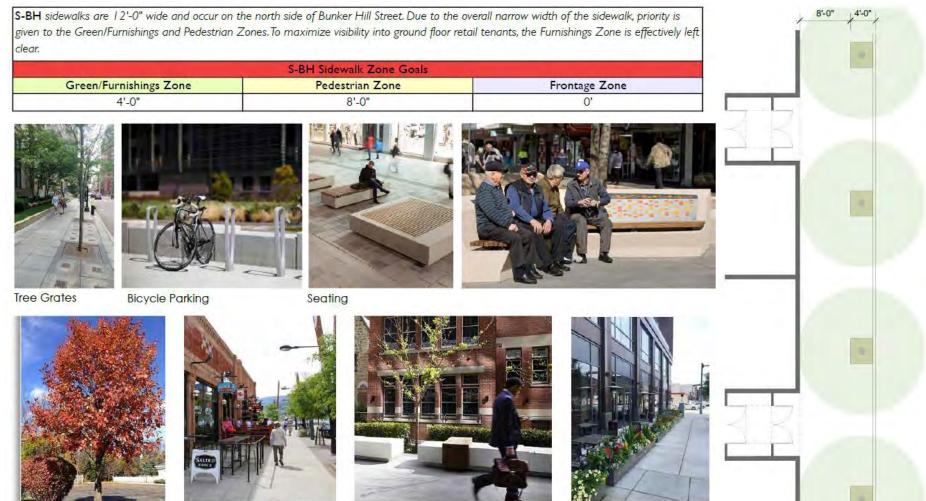
### Sidewalk Types







### Sidewalk Types



Street Tree - Red Oak







### Sidewalk Types

S-MED sidewalks occur on the south side of Medford Street. The Green/Furnishings Zone (together with the parking lane) separates pedestrian traffic from the busy street and accommodates stormwater infrastructure. The Pedestrian Zone width is generous for ease of travel while the Frontage Zone is less deep than other blocks due to the lack of private residential entries and a variety of public uses along Medford Street.

S-MED Sidewalk Zone Goals					
Green/Furnishings Zone	Pedestrian Zone	Frontage Zone			
8'-0"	7'-0"	0'			





Rain Garden



Concrete Planter Curb

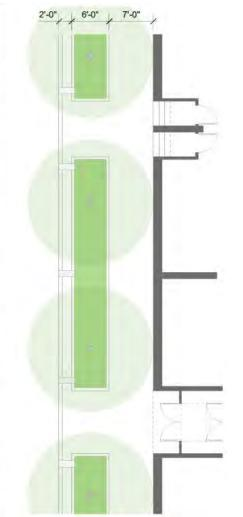
Lush Planting











5

SunCal

CORCORAN

S ON

Associates

IEN

### Street grading

4 100 1

Stantec ground



www.metec.com

Associates

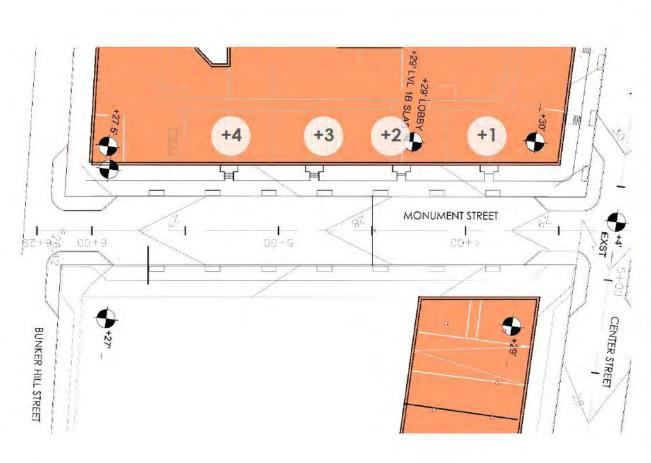
Street grading







### Access to Buildings









#### Public Facing – Monument Street







### Access to Buildings



### Courtyard Edges



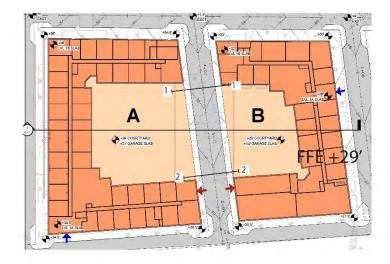




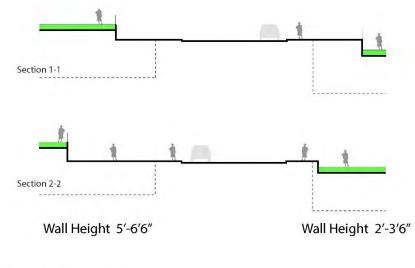
### Courtyard Relationships to street



### Courtyard Relationships to street







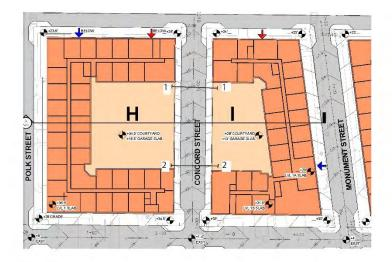
Sections are representational only. Exact dimensions may have changed.

A-B Courtyard Edge

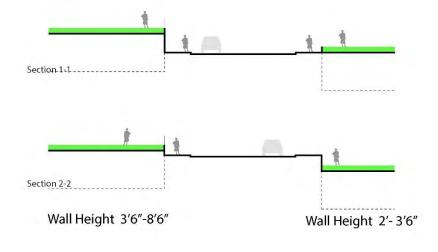




### Courtyard Relationships to street







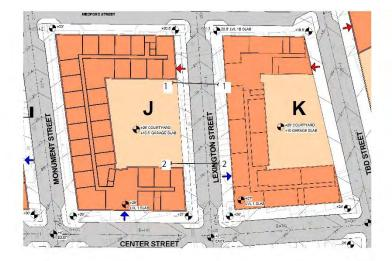
Sections are representational only. Exact dimensions may have changed.

H-I Courtyard Edge

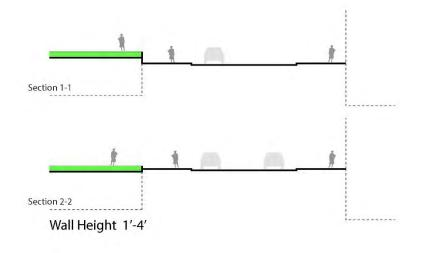




### Courtyard Relationships to street







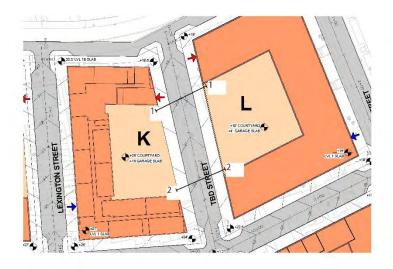
Sections are representational only. Exact dimensions may have changed.

J-K Courtyard Edge

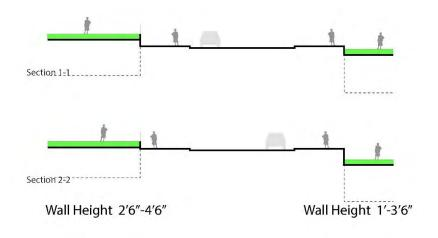




### Courtyard Relationships to street







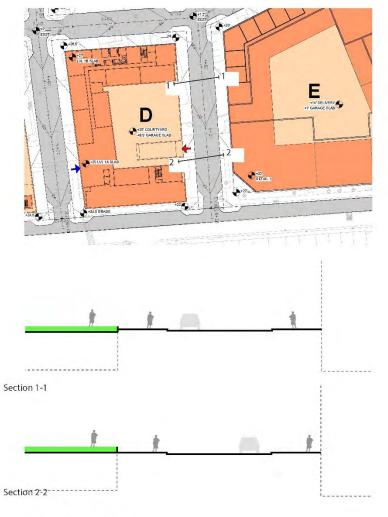
Sections are representational only. Exact dimensions may have changed.

K-L Courtyard Edge





### Courtyard Relationships to street



Wall Height 1'-2'



Sections are representational only. Exact dimensions may have changed.

D-E Courtyard Edge





### A&B Courtyard Edges



Green Terrace





### A&B Courtyard Edges









### A&B Courtyard Edges

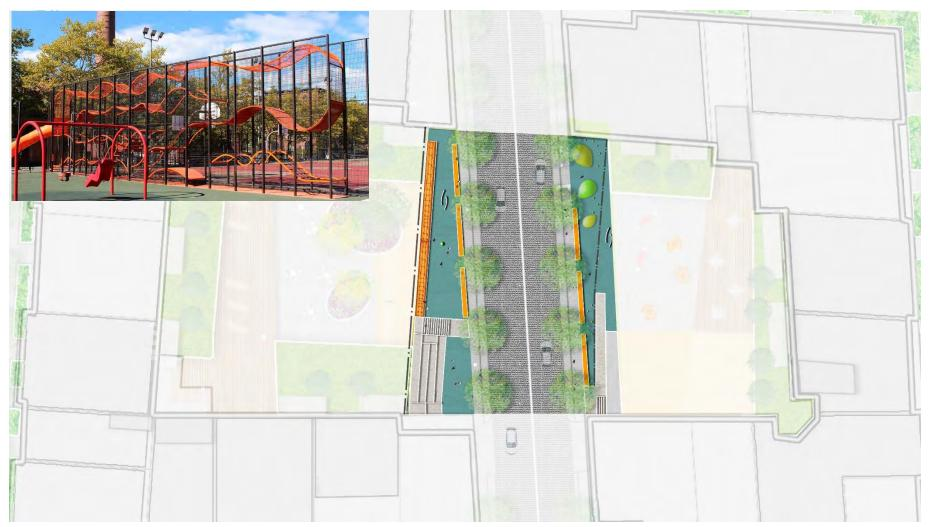








### A&B Courtyard Edges



Play Ground





### A&B Courtyard Edges









### A&B Courtyard Edges



#### Play Ground







### A&B Courtyard Edges



#### Platform





### A&B Courtyard Edges









### A&B Courtyard Edges



#### Platform





### A&B Courtyard Edges









MEDFORD STREET CENTER STREET D B BUNKER HILL STREET




One Charlestown



DM

Parks

Parks







#### Monument Park







#### Monument Park







#### Monument Park







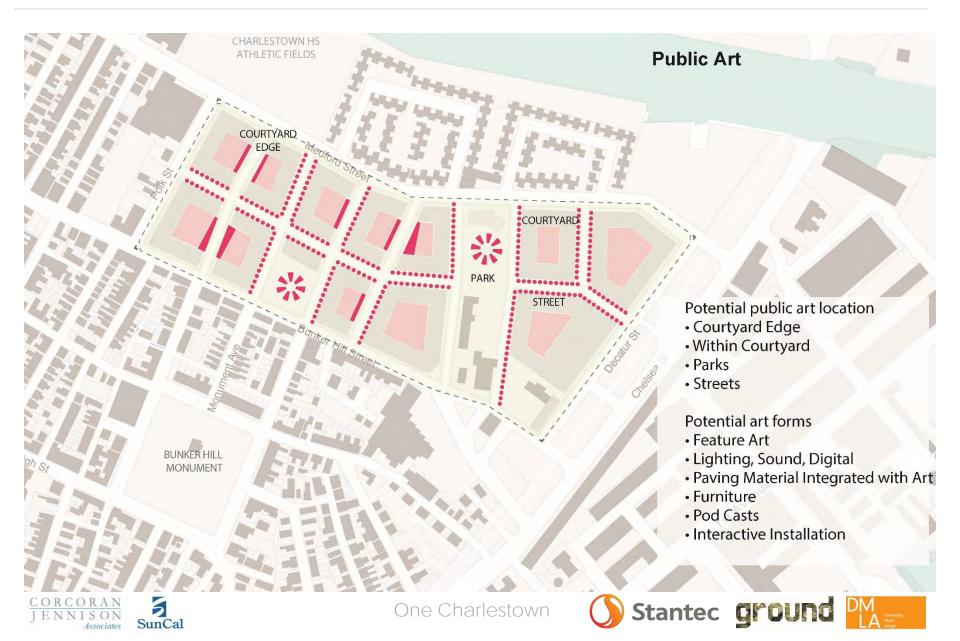
#### **Community Benefit**







#### **Community Benefit**



#### **Community Benefit**









#### **Community Benefit**

